
Centerline, Inc.

513 E. Wisconsin Avenue Appleton, WI 54911 Phone (920) 730-0615 Fax (920) 730-0622 E-mail <u>info@ctrline.net</u> Website www.ctrline.net



GEO CENTER

Geometric measurement of machines and assets directly on your PC



GEO CENTER

One software for a wide range of applications

Straightness

- Straightness of rails and guides
- Straightness of machine foundations
- Positioning of rotating axes and bores
- Measurement of deflection on rams, actuators and extrusion presses

Level, inclination, plumbness

- ▶ Level of machine foundations
- ▶ Level of machine half casings
- ▶ Measurements of surfaces with any inclination
- ▶ Measurement of inclination along edges and rails
- ▶ Plumbness of vertical shafts and surfaces

Flatness

- ▶ Flatness of machine foundations
- ▶ Flatness of machine tool tables
- Flatness of circular and square flanges
- ▶ Comparison of machine half casings

Parallelism and right angle

- ▶ Parallelism of crane rails
- Parallelism of any two surfaces, e.g. flanges of a wind turbine, foundations of a motor-pump set or a ship's propeller lines
- Perpendicularity of machine components



GEO CENTER

One software, many possibilities

Direct measurement on your PC

GEO CENTER is a newly developed software platform for the geometric measurement of machine foundations, components and assets. The software allows the user to carry out complete measurement tasks seamlessly from a central software application on their laptop.

Using GEO CENTER, users can prepare and carry out the measurement tasks, analyze the results and create reports directly on a Windows-based laptop.

The measurement data is transferred via Bluetooth® from our proven PRUFTECHNIK measurement sensors directly to the GEO CENTER software installed on the laptop. This means that a handheld computer is no longer needed to perform the measurement task. The software offers flexible connections and can be used with different PRUFTECHNIK laser and sensor components depending on the measurement application.

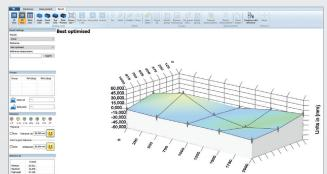
Prepare measurement task

- Use standard or personalized measurement templates
- Create templates from existing measurement files
- Input a user-specific bracket offset for flexible definition of the measurement planes
- ➤ Take measurement points directly on the laptop or with a Bluetooth® remote control

Analyze measurement results

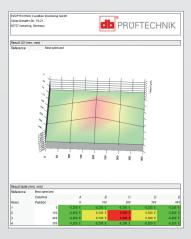
- Display measurement results in 2D or 3D
- ▶ Check measurement results for repeatability
- ▶ Input user-specific tolerances
- ▶ Simulate measurement results (manual input of readings)
- ▶ Edit measurement point subsequently

The first plane of the part of



Archive and report

- Customize measurement reports (company logo, content)
- ▶ Back up measurements, import and export measurement files (.csv)



PRUFTECHNIK

Proven technology for all industries


GEO CENTER system requirements	
Operating systems	Windows 7 (32/64 Bit), Windows 8 (32/64 Bit), Windows 8.1 (32/64 Bit) and Windows 10 Not supported: Windows 8 RT and Windows 8.1 RT
Screen resolution	1280 x 1024
CPU	Intel or AMD (x86 or x86-64)
RAM	Minimum 1 GB
Free disk space	Minimum 500 MB
Connections	USB, Bluetooth® or Wifi
Installation	Internet

PRUFTECHNIK offers solutions in the following areas









www.pruftechnik.com

LEVALIGN®, sensALIGN®, INCLINEO® and PENTALIGN® are registered trademarks of PRÜFTECHNIK Dieter Busch AG. No copying or reproduction of this information, in any form whatsoever, may be undertaken without express written permission of PRÜFTECHNIK Dieter Busch AG. The information contained in this leaflet is subject to change without further notice due to the PRUFTECHNIK policy of continuous product development. PRUFTECHNIK products are subject to patents granted or pending throughout the world.

© Copyright 2017 by PRÜFTECHNIK Dieter Busch AG.





PRUFTECHNIK Condition Monitoring GmbH Oskar-Messter-Str. 19-21 85737 Ismaning, Germany Tel.: +49 89 99616-0 Fax: +49 89 99616-200

Fax: +49 89 99616-200 info@pruftechnik.com www.pruftechnik.com